USA – Coast to coast 22. September – 12. October



We stayed at the Hotel Circus Circus in Reno. This is the view from our room.



On October the 7th we traveled to <u>Virginia City</u>. We started with participating in a camel-racing outside the tourist office.



This is the main street through town.



There were many who would follow the train up to silver and gold mines. The station is located at the bottom right of the church.





This lady at the tourist office responded willingly to questions about the city. <u>Website</u>.





The station building.



Old train wagons.

The station clock.



It is this train that was about to go.



Most sat in the open wagon. We decided not to join.



This is one of the mines that are possible to see along the railway. The company that operates the railway is called <u>Virginia & Truckee Railroad Company</u>. They have trips to <u>Gold Hill</u> and <u>Carson City</u>.



We went up again to the main street. <u>St. Paul's Episcopal</u> <u>Church</u> lies to the right and <u>St. Mary Catholic Church</u> to the left.



We saw many of these plants the along the roads in Utah and Nevada.



It was nice and warm in the sun, and the lizards were out.



It was possible to go sightseeing, <u>Trolley Tour</u>, with these buses.







These two in the group bought hats.



This is the office of the Virginia & Truckee Railroad.



Suicide Table.



Bucket of Blood Saloon.



In this shop they made the hats while waiting.



EXAMPLES ON THIS PROVIDES.

The table is inmost in Delta Saloon.



Pipers Opera House.



Bonanza Saloon.



View from the veranda.





Silver Stope Indian & Sterling Silver.



We had lunch at Mustang Ranch Steakhouse.





How it looks inside.



The way it was Museum.



A large gold nugget.





Steam wagon.



There was a bank here before. Now the bank vault is an attraction.

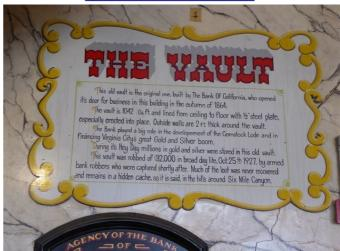


The miner is moving down in the mine.





Ponderosa Saloon & Mine.





Information poster about the mine Comstock Lode.



The basketball team, Virginia City Muckers, won the series the first time in 1958-59.



An old photograph of Virginia City.



Last time in 2009-10.



Here is a ball every time they have won, 18 times. A period, they won five years in a row.



I had a long talk with the barman.



Then we drove out of Virginia City and back to Reno.



On October the 8th, we ran the final leg against San Francisco. This is the first stop in <u>Squaw Valley</u> where Winter Olympics were held in 1960.





These two monuments standing on either side of the road leading up to Squaw Valley.



Here we are in the parking lot at the facility.



One of the mast for the ski lift downhill.



There are several shops, hotels and restaurants here.



This mast stand high up the hill.











This is the starting point for the <u>Western States</u> <u>Endurance Run</u>.











Pioneer Ski Area of America – Squaw Valley.









We had lunch right outside Sacramento, on <u>Silver Skillet Diner</u>.



On our way into Sacramento.



The building resembles Capitol in Washington.




If we look west, we see this.




Sacramento is the capital in California.



Here we see California State Capitol.





Then we continue. This is a bridge across <u>Sacramento</u> <u>River</u>, which go through the city.

California



Hovedstad: Sacramento Største by: Los Angeles Areal: 423 969, 58 km2, nr 3 Befolkning: 37 253 956 Tetthet: 87,87 innb./km2 Kallenavn: Golden State Tidssone: UTC -8/-7 Innlemmet: 1872, nr 31 Kjent for: Golden Gate Bridge og Hollywood Forkortelse: CA





Staten California er en delstat på vestkysten i USA. Det er delstaten med høyest innbyggertall, og er hjem til mer enn én av åtte amerikanere.

Californias varierende geografi inkluderer for eksempel strender langs sør-kysten, Sierra Nevada-fjellene i øst, Redwood nasjonalpark i nordvest, Yosemite nasjonalpark, Kanaløyene og både Mojave- og Sonaraørkenen i sørøst. I midten av staten ligger Central Valley.





Kilde: Wikipedia

Information about California.





There goes a canal from <u>Suisun Bay</u> to Sacramento, <u>Sacramento Deep Water Ship Channel</u>, into <u>Port of</u> <u>Sacramento</u>.



Then a glimpse of <u>Napa River</u>.



The traffic was dense.



Looking across San Fransisco Bay to San Fransisco.





About to cross Napa River Bridge.



Golden Gate Bridge.



Over the bridge.





At the end of the bridge there is a short tunnel.



Through the streets in San Fransisco.



Alcatraz.



The Pacific Ocean.



San Francisco Children's Musical Theater.





In San Fransisco we stayed at Holiday Inn San Francisco-Fishermans Wharf