TRIP TO WEST NORDWAY 17. AUGUST – 30. AUGUST Day 4 and 5



When we came to <u>Kristiansund</u> on Friday the 19th of August, we took in at <u>Atlanten Turistsenter</u> in the outskirts of the town.




A picture from the site.



The next day, Saturdy the 20th, we took a trip down to the harbor. This is at Sørsundet (south strait) and we can see <u>Sørsundbrua</u>, which goes over to the island Innlandet.



At Sørsundet with a view over to the island Nordlandet.



A view over to the islands Gomalandet and Nordlandet.



Sparrows at the quayside.



The sparrows like the shrub.



The sound boat goes between the four parts of Kristiansund.





The fishwife. The herring boy. These statues is standing on Kirkelandet where the sound boats lay to.



The pedestrian street.


A figure in a garden.



Up at the <u>memorial stone</u> on Innlandet. We went with the car over Sørsund bridge and parked just below the stone.



Nice view over Kirkelandet and Gomalandet.



A view towards Sørsund bridge.


A view towards Kirkelandet.





Back in the middle of the town and the <u>town waterfall</u> with a small bridge at the top.

At last the text on the memorial stone.





Up in the hill above the town lies a couple of dams that earlier were used for fresh water supply. <u>Vanndamman</u> seen towards east.

Vanndamman sett towards west.



Here are barbque grill and benches to sit on.

View southwards.



The next day, Suntay the 21st we had planned to go to <u>Grip</u> with <u>Gripexpressen</u>. The trip was going to last 3 hours. It turned out that this boat didn't go this day. It was this old sail ship lying here. We had to sand ouside during the trip back and forth. It was cold that day and rain, so we didn't go.



A view of the quay aresa.





Here the camping car is standing, waiting for us.

We moved therefore on through <u>Atlanterhavstunnelen</u>.



On the other side we came out in daylight again at <u>Averøy</u>.



Nice coastal landscape.



Here we are arriving at <u>Atlantic Ocean Road</u>. Link to <u>Visitkristiansund</u>.

Storseisundet bridge is the biggest and best known of the bridges along the Atlantic Ocean Road.



We stopped at a car park to take a picture before we went over the bridge.



There was a stone monument on a little hill near the car park.



Going over Storseisundet bridge.



The bridge seen from the other side.

This is <u>Bud</u>. We made a little stop there.



Boat houses in Bud.



We walked up to a little hill where Ergan fort lies. Today it is a museum and here are a couple of weapons, which are not needed any more.



The view from fort.



Looking down on a collection of various kinds of stone.

One of the bunkers.





There was a memorial stone up there. The text.

The privy council in Bud 1533 Erected 1933 The Germans took it down in 1941 Erected again the 17th of May 1946



After having visited Ergan fort, we walked down again and had a Sunday buffet at the restaurant which is called "Bryggjen på Bud". Good food.



A big haddock head in the entrance hall of the restaurant.




While in Bud, it started to rain quite much, so we went directly to <u>Molde</u> to find a camping site.



We moved in at <u>Kviltorp Camping</u>, which lies in the outskirts of Molde.



The camping site lies down to the fjord. The surroundings looks like this. Quite idyllic.



At the camping site.

This is the route, which we used this day.

LINK TO NEXT STAGE