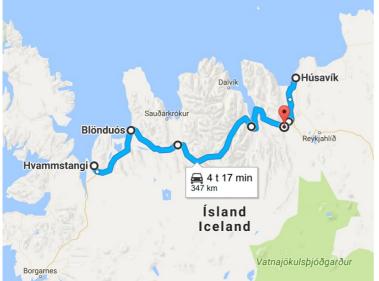
ICELAND 11. JULY - 18. JULY



Day 3, on July the 13th, we drove further east. This is our driving route.



Here we are passing <u>Blönduós</u>. This is the <u>church</u>. We thought it was so special that we had to have a picture of it.



Up in <u>Vatnsskard</u> stands a monument for the poet <u>Stephan G. Stephansson</u>.



Further on.







There is grown some grass on the Island.





















This is Akureyri. A cruise ship is in port.















This is Akureyri church.





The church stands on top of a small hill with this view.





We drive south out of town.



A fountain on the outskirts of town.



At the other side of Eyjafjörður, looking back to the town.



We head north on the east side of the bay.









Next stop is at Goðafoss.

















From Goðafoss we continued towards <u>Húsavík</u>.



There were quite a few tourists at the waterfall.

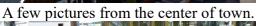






Here we are in <u>Húsavík</u>. It is popular with whale watching here.















Salka restaurant.



Husavik kirke.



Gamli Baukur restaurant.



Then we drive south again.



We took some pictures of the city from the south.





South of the town is a bay called <u>Skjálfandi</u>.

Approximately where the river <u>Laxá</u> goes into the bay, this monument is standing.







Some pictures from the area where Laxá flows into the sea.





Looking towards Æðarfossar.









Next stop was at <u>Fossholl Guesthouse</u>, which is right next to Goðafoss. We stayed in the apartment on the right.





We ate dinner in the main house. Very good food. I had lamb chops and Anne Berit had wild trout from <u>Svarta</u>.



So funny. I ate up all my food.



While we ate, we looked at those campers who pitched tents at the campsite.



As we walked from the restaurant, we noticed this old milk can with artificial flowers.

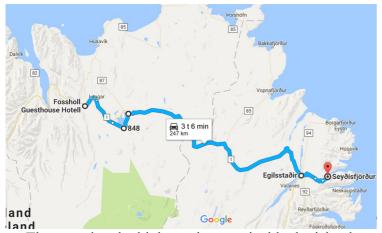


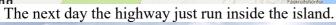
Later in the evening there were several birds that had an evening meal in the grass outside our apartment.













The first stage went around Mývatn.









Very special lava formations.




Then a last view of Mývatn before we depart.





Then there was many horse photos.













Then a flower picture



Then a detour to Myvatn Nature Baths or Jarðböðin nature baths.



It is hot steam that rises in many places.



This is the house where one enters into the baths.



The entrance.







Posters.




The area is called Bjarnarflag.



Down in the valley there is a heat power station, Bjarnarflag Power Station.



The area is very unstable and steam rising up in many places.



We drove on over Namafjall. On the other side lies <u>Hverir</u> or Hverarönd.



This is another geothermal active area.



Sulfur-containing steam rising up everywhere.



The steam and water is 80-100 degrees so it is marked up where it is safe to go.

















This is a large <u>fumarole</u>.





Finally pictures of us.